

Proceeding of the 1st International Conference of the Faculty of Archaeology, Luxor

University.

"Antiquities, Cultural, and Civilizational Heritage in the Arab World"

14 to 16 February 2023, Luxor, Egypt.

PRINT-ISSN: 3009-6081 / ONLINE-ISSN: 3009-7371

Website: https://licfa23.conferences.ekb.eg/

# **Police Chief inscription ( SRY)**

### Heba Saad Harby

### Antiquities inspector and Master's researcher, Aswan, Egypt

### Abstract

The rock inscriptions are located on the eastern bank of Aswan on the road between Aswan and Philae. These inscriptions are found in several groups, most of which date back to the Middle Kingdom period and a few to the New Kingdom and Late period. These inscriptions can be divided into two types: royal inscriptions and inscriptions for elite employees.

These inscriptions are some way related to protection work for trade with the south, where employees recorded their names and titles while supervising the protection of trade.

Among these inscriptions, there is an inscription of the police chief (Sry) in the Arab Contractors area. The study will deal with this inscription in some detail to show its importance in understanding the importance of these inscriptions. This inscription is a typical example of an inscription in the Middle Kingdom, where the inscription mentions the members of the owner's family and their titles.

The city of Aswan is famous for another feature it is an area of ancient archaeological quarries, especially for granite stones, which are spread on the eastern bank of the city of Aswan. These quarries have been used since the beginning of the dynasties until now. In ancient times, some heads of missions recorded some of the news of these missions on stones close to ancient quarries or near roads for transporting stone blocks.

### Keywords

Rock inscription- Aswan-Middle kingdom- First cataract- Police Chief (Sry)

نقش قائد الشرطة ( سری) هبة سعد حربی مفتشة آثار – باحثة ماجستير، أسوان، مصر

#### الملخص

تقع النقوش الصخرية على الضفة الشرقية لمدينة أسوان على الطريق الواصل بين أسوان وفيلة . توجد هذه النقوش في عدة مجموعات يعود معظمها إلى عصر الدولة الوسطى وقليل منها إلى عصر الدولة الحديثة والفترة المتأخرة .ويمكن تقسيم هذه النقوش إلى نوعين: نقوش ملكية ونقوش لصفوة الموظفين .وترتبط هذه النقوش بشكل ما بأعمال الحماية للتجارة مع الجنوب، حيث قام الموظفون بتسجيل أسمائهم وألقابهم أثناء الإشراف على حماية التجارة .ومن بين هذه النقوش نقش قائد الشرطة (سري) أممائهم وألقابهم أثناء الإشراف على حماية التجارة .ومن بين هذه النقوش نقش قائد الشرطة (سري) أهمية هذه النقوش .ويعد هذا النقش نموذجا لنقش عصر الدولة الوسطى، حيث يدا الفراد عائلة أهمية هذه النقوش .ويعد هذا النقش نموذجا لنقرش عصر الدولة الوسطى، حيث يذكر النقش أفراد عائلة

تشتهر مدينة أسوان بميزة آخري وهي أنها منطقة محاجر أثرية قديمة خاصة لاحجار الجرانيت الذي يتنشر في الضفة الشرقية لمدينة أسوان وقدأستخدمت هذه المحاجر منذ بداية الاسرات وحتي الآن، وفي العصور القديمة سجل بعض رؤساء البعثات بعض آخبار هذه البعثات علي الاحجار القريبة من المحاجر القديمة أو بالقرب من طرق نقل الكتل الحجرية . الكلمات الدالة

النقوش الصخرية – أسوان – الدولة الوسطى – الشلال الاول – قائد الشرطة (سرى)

### **Introduction**

The first cataract area in Aswan <sup>(1)</sup>. It contains a group of rock inscriptions dating back to different eras. These inscriptions are carved on granite rocks. They are found on the eastern and western banks of the Nile. divided into: texts only, texts with figures and figures only (textless) (<sup>2)</sup>. These inscriptions have been known to archaeologists for a long time. Where it was mentioned by :-

**Richerd lepsius:** His copies drew very good because made by the specialist painters on hieroglyphic.

**Petri&Griffith:** surveyed the Aswan area and copied the inscriptions without scenes, wrote a description of the scenes beside the inscription and mentioned the site of the inscriptions.

**De Morgan:** recorded the inscriptions, drew scenes beside the inscriptions and mentioned the sites of these inscriptions .

Labib Habashi: recorded the inscriptions and he selected specific inscriptions, copied inscriptions and scenes, transliteration, translation, titles and names linked elsewhere, and explained the difference between formulas.

**Delia, R.D:** recorded the inscriptions and made maps showing the sites of inscriptions in the first cataract area.

#### The joint Egyptian /German mission

recorded the inscriptions in a "Description sheet" designed by mission to collect all information about the inscriptions, the mission not only mentioned the inscriptions site, but also gave the coordinates by "GPS", and also limited the direction of the inscriptions.

<sup>&</sup>lt;sup>(1)</sup> The first cataract area extends from Aswan in the north to the Low Dam in the south.

<sup>&</sup>lt;sup>(2)</sup>Linda Borrmann Dücker, Men at work (Text less rock inscriptions in the Aswan area.

#### The rock inscriptions in Aswan area

These inscriptions were divide into groups such as (Gebel Taqouq inscriptions - TV inscriptions - The Arab Contractors inscriptions - Royal stelae inscriptions - Tabyat al-Sheikh inscriptions).

# Map

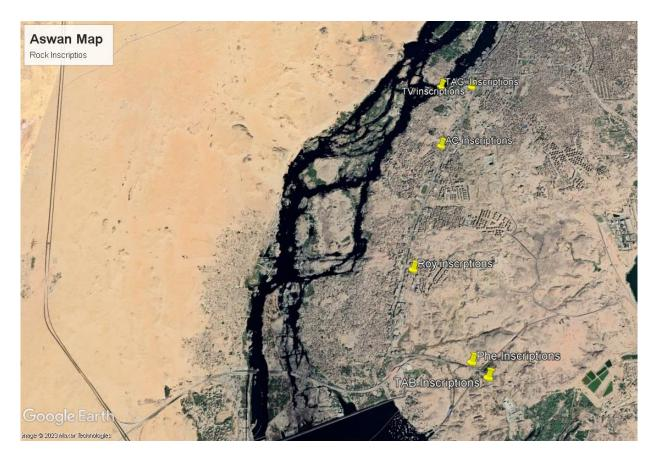


Fig 1: Google earth map showing the locations of the rock inscriptions groups, which are the work sites of the joint Egyptian-German mission.

### Arab contractors inscriptions site

Location: On the road leading from Aswan to Philae, inside the Arab Contractors company.

Rock type: Granite stone.

The direction of the inscriptions: towards the east, north and south.

Мар



Fig 2: Google earth map showing the Arab contractors inscription site.



Fig 3: Photos of the Arab Contractors inscriptions site.

### **Police Chief Inscription (SRY)**

This inscription which is one of the inscriptions of the Arab Contractors group dates back to the middle kingdom period, and this inscription talks about the chief of police (Sry) and his family.





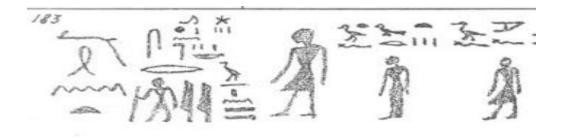
Fig 4: Police Chief Inscription (SRY)

### Previous studies on this inscription:-

-Petrie, W. M. F. (1888). A season in Egypt, 1887 (Vol. 35): Field & Tuer. VII, Plate 165



-Morgan, J. (1894). Catalogue des monuments et inscriptions de l'Egypte antique: Iere Serie. Haute Egypt. I. De la frontiere de Nubie a Kom Ombos : Holzhausen. P.26, No.183



### The study

- This site is place work of the joint Egyptian-German mission (Egyptian side) in the seasons (2010-2015).<sup>(3)</sup>

- The inscription taken no (ASW/ AC/05). This number is from the Egyptian side of the joint German - Egyptian mission.

- In this study, this rock will be divided into three parts :-

Part (A):




Fig 5: part (A) from inscription

<sup>&</sup>lt;sup>(3)</sup> The Egyptian side from joint Egyptian- German mission contain of :-

<sup>-</sup> Adel Kekany - field Director -Heba Saad Harby -Member-Mohamed Nagm - Member-Adel Tohami

<sup>-</sup> Member-Mahmoud Makhater- Member

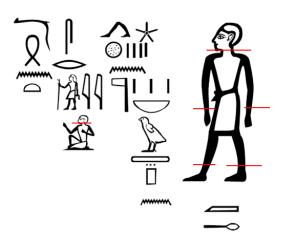


Fig 6: Inscription Drawing by (Heba Saad Harby)

Transliteration: -

- *ìmy-r* Šnt šry
-*ìw.(t) dw3 sp 4 n ntr.w nb.w t3 pn*-*m3ś*-ħ*rw*<u>Translate:-</u>
-Chief of police (Sry) justified, coming and praying four times to all the gods in this region.

Comment:-

- imy-r Šnt Ward p.50 no .350 - Sry (Ranke p.317.no6)

### Another Inscription for (Sry)

On Sehel Island, there is another inscription of police chief (Sry)

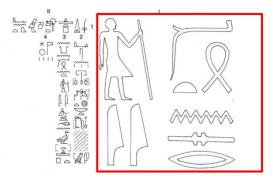


Fig 7: Inscription Published in the book of A.Gasse, Rondot .Cairo 2007. P.102-103.

## <u>Part (B):</u>



Fig 8: part (B) from inscription

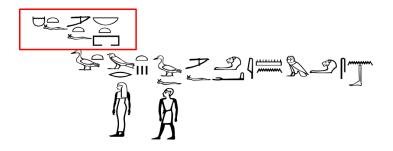


Fig 9: Inscription Drawing by (Heba Saad Harby)

Proceeding of the 1<sup>st</sup> International Conference of the Faculty of Archaeology, Luxor University, 14 to 16 February 2023, Luxor, Egypt.

Transliteration: -

- hmt.f mrt.f nb.t- pr
- s3.t- wrt
-s3.f mry.f h3ty-c imn- m- h3t- snb

# Translate:-

-His wife, his beloved, the lady of the house Sat- weret. -His son his beloved, the prince (imn- m- h3t- snb).

## Comments:-

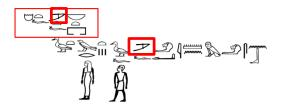
-S3t Wrt (Ranke,P.N,P.288,No1)

- (imn- m- h3t- Snb.w) (Ranke,P.N,P.28,No13).

## Study result:



- This part of inscription not published in petrie and De Morgan.



- All the inscription signs wrote from left to right except sign mr Wrote from right to left. I think this is a mistake from the writer.

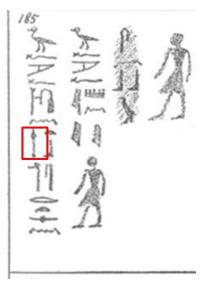
Part (C):



Fig 10: part (C) from inscription

Previous studies on part (c) :-

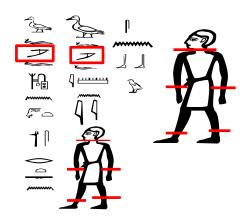
1- Petrie, W. M. F. (1888). A season in Egypt, 1887 (Vol. 35): Field & Tuer. VIII, Plate 170



2-Morgan, J. (1894). Catalogue des monuments et inscriptions de l'Egypte antique: Iere Serie. Haute Egypte . I. De la frontiere de Nubie a Kom Ombos : Holzhausen.

P.26, No.185





### Fig 11: Inscription Drawing by (Heba Saad Harby)

### <u> Transliteration: -</u>

-s3.f mr.f sš n hnr.t sn- wsrt
-s3.f mr.f imny snbb.w
<u>Translate :-</u>
His son beloved of him scribe of the prison sn.wsrt
-His son beloved of him imny sn.bbw

### Comment:-

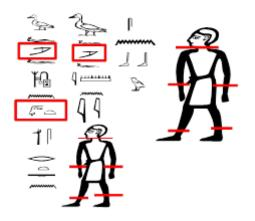
- sš n hnr.t (Ward,w,index of Egyptian titles.P.163,No1410)

-(sn- wsr.t) (Ranke.p. 86,No. 23).

-imny snbb.w

İmny (Ranke .p. 31, No. 13).

snbb.w (Ranke .p. 315,No. 5).



### <u>Study result</u>

- Sign(hnr.t ) is written by Petrie and De Morgan in the wrong way but the right sign is  $\sum$  Which I do it with Jesh program

- The mr sign wrote also from right to left.

The cut off signs in the figures

All figures in the three parts contain lines such as cuts on the neck, arms and feet. because the People in the ancient times believed that ancient images could be dangerous, so they cut off their hands, feet and necks to be sure this figures could not do anything bad to them.

### **Inscription Description: -**

-Rock surface: Matt, flat and compact, there is natural line in the rock horizontally

- Rock color: Brown

-Technique: The signs carved by punctual chisel

-Orientation: facing north toward ancient wall.

### -Measurments of inscription

Height: 1.44 m

Weight: 2.99m

Deepth:2mm

GPS: 9 M

Small hieroglyphs sign: 16 cm ( )

Large hieroglyphs sign :45 cm (  $\begin{pmatrix} 4 \\ & \end{pmatrix}$  )

Small figure: 33 cm

Large figure: 100cm

# **Conclusion**

- From This study we knew who passed from this way in the Middle kingdom period, the name of the police chief is (Sry), his titles and family (wife and sons), also their position.

- Police chief (Sry) has another inscription in Sehel Island, and the study still continue to know new information.

# Acknowledgements

I thank Prof.Dr. Khaled Abd El Naeem - Dean of the Faculty of Archeology, Luxor University,Prof.Dr. Stephan J.Seidlmayer Director of the German side of the (joint Egyptian-German Mission),MR. Adel Kelany- field Director of the Egyptian side of the (joint Egyptian-German Mission), Dr. Linda Borrmann field Director of the German side of the (joint Egyptian-German Mission)and Mrs.Elisabeth Wiegner a member of the German side of the (joint Egyptian-German Mission) for their help and support.

# Bibliography

1-Petrie, W. M. F. (1888). A season in Egypt, 1887 (Vol . 35): Field & Tuer.

2-Morgan, J. (1894). Catalogue des monuments et inscriptions de l'Egypte antique: Iere Serie. Haute Egypte . I. De la frontiere de Nubie a Kom Ombos : Holzhausen.

3- Habachi, L(1973). Graffiti in the area of first cataract.

4-William A. Ward. Index of Egyptian administrative and religious titles of the middle kingdom with a glossary of words and phrases used.

5-Hermann Ranke. Die Ägyptischen Personenn Namen.

6-Stephan, S. (2013). Rock inscriptions in the Aswan : from Epigraphy to Landscape Archeaology Paper presented at the First Cataract of the Nile : one region -diverse perspectives Berline –Germany.

7-GASSE, A. & RONDOT, V. 2007. Les inscriptions de Séhel, Le Caire, Institut français d'archéologie orientale.

8- Delia, R. D., first cataract rock inscriptions : some comments, maps ,and anew group, Jestor ,JARCE90,93,PP71-91.

9- Linda Borrmann Dücker, Men at work (Text less rock inscriptions in the Aswan area.